PRE-SUBMISSION CONSULTATION REPORT

APPENDIX L





Sydney Metro City & Southwest

Pitt Street South over station development:

Pitt Street South OSD Concept SSD Application August 2018

Applicable to:	Sydney Metro City & Southwest	
Author:	Transport for NSW	
Owner	Transport for NSW	
Status:	Final	
Version:	#3	
Date of issue:	August 2018	
© Sydney Metro 2018		

Contents

1	Introduction	4
1.1	Purpose	4
1.2	Communication objectives	4
1.3	Key stakeholders	4
2	Community engagement timeline	5
2.2	Integrated Station Development communication materials	6
3	Community engagement	14
3.1	Community contact and information points	14
3.2	Sydney Metro City & Southwest website	14
3.3	Community information sessions	15
4	Stakeholder engagement	16
4.1	Stakeholder engagement	16
4.2	Project-wide stakeholder engagement	16
5	Industry engagement	19
6	Environmental Impact Statement consultation – Pitt Street South OSD	20
6.1	Public exhibition and consultation	20
6.2	Submissions	20
List o	of figures	
Figure Figure Figure Figure Figure	e 2.2 Newspaper advertisement (including example of non-English version) e 2.3 Media release e 2.4 Sydney Metro website information e 2.5 Integrated station development booklet e 2.6 Pitt Street integrated station development newsletter e 2.7 Pitt Street EIS summary e 2.8 Information boards used to illustrate Pitt Street integrated station development	7 8 9 10 11 12 12
l ist d	of tables	
	2.1 Integrated station development engagement activities	5
	3.1 Community contact and information points	14
Table	4.1 Stakeholder engagement	16

1 Introduction

1.1 Purpose

The purpose of this report is to support the stakeholder and community engagement process detailed in Chapter 5 of the Environmental Impact Statement (EIS) for the Pitt Street South over station development (OSD) concept State Significant Development (SSD) Application. It outlines the engagement activities carried out in the lead up to exhibition of the concept SSD Application to ensure all stakeholders are aware of the project and have the opportunity to input into the planning and assessment stages. Further detail of the consultation undertaken, the issues raised and how those issues have been addressed is contained in Chapter 5 of the EIS.

1.2 Communication objectives

Community and stakeholder feedback plays a significant role in the development of Sydney Metro. The Sydney Metro communication objectives include to:

- Communicate the rationale for the project and the broader network benefits it would deliver, including how it fits into the NSW Government's plans to increase Sydney's rail capacity
- Communicate the Sydney Metro concept and timing
- Build community and key stakeholder relationships and maintain goodwill
- Provide information about the planning approvals process and encourage community participation
- Clearly communicate the corridor protection and property acquisition process
- Provide timely feedback to community issues, enquiries and complaints

The project team has developed a comprehensive community and stakeholder engagement program to proactively engage with local communities, key stakeholders and government agencies.

1.3 Key stakeholders

Feedback from stakeholder and community engagement for Sydney Metro City & Southwest has formed an integral part of informing and scoping investigations for the Pitt Street integrated station development including the Pitt Street South site.

Key stakeholders for the project include (but are not necessarily limited to):

- State government agencies
- Local councils
- Public utilities
- Business and industry groups
- Public transport customers
- Directly impacted stakeholders
- Directly impacted communities and businesses
- The broader community.

2 Community engagement timeline

Sydney Metro City & Southwest began its broad engagement with the community and stakeholders in June 2014, including consultation about Pitt Street Station (North and South sites). Community engagement has continued through all of the planning approval stages, including the preparation of the Chatswood to Sydenham EIS and all subsequent modifications.

The concept of integrated station development was formally announced to the community in November 2017. A range of early engagement activities were undertaken prior to lodgement of the application in order to engage with industry, the local community and stakeholders about integrated station development at the Pitt Street North and South sites. Consultation aimed to keep the community informed and to provide opportunities for feedback. Specific engagement activities for integrated station development at the Pitt Street North and South sites are outlined in the following table.

Table 2.1 Integrated station development engagement activities

Activity	Content	Date
Industry briefing	Booklet updating industry on project contract packages, delivery strategy and future market soundings	2 November 2017
Media release	'New City Metro stations to shape Sydney' Issued by Minister for Transport and Infrastructure, Andrew Constance	1 November 2017
Community newsletter	'A new vibrant precinct for the Sydney CBD' Distributed to residents and businesses around the Pitt Street South site	November 2017
Website	New integrated station development page uploaded to Sydney Metro website	November 2017
Facebook	Integrated station development post uploaded to Sydney Metro Facebook page	1 November 2017
Integrated station development book	Booklet of concept proposals for integrated station development on Sydney Metro	November 2017

Activity	Content	Date
Community information session	Displays, information and expert members of the project team made available to answer questions from the community	21 November 2017

2.2 Integrated Station Development communication materials

In November 2017, an information booklet on integrated station development was published. This booklet provided further information for development at Pitt Street, Victoria Cross, Crows Nest and Martin Place Stations. It also provided information to the community and stakeholders on the opportunity for Sydney Metro to create exciting opportunities to bring together international best practice and innovative urban thinking to shape and create vibrant and attractive places in the precincts surrounding each station.

The booklet detailed the concept proposal for Pitt Street South: a 65-storey residential tower with about 300 apartments, and residential amenities.

Other collateral used for engagement during this period included newspaper advertisements, a media release, information on the Transport for NSW and Sydney Metro City & Southwest websites, distribution of the Integrated Station Development booklet (refer **Figure 2.5**), Pitt Street integrated station development newsletter and the Chatswood to Sydenham EIS summary. A community information session was also held on 21 November 2017.

Figure 2.2 Newspaper advertisement (including example of non-English version)





City&Southwest



Integrated Station Development

Sydney Metro is Australia's biggest public transport project and will shape Sydney for generations to come.

Not only will this new mass transit system move more people safely and reliably than ever before, it will unlock the potential of Sydney as a growing global city – creating new and diverse opportunities to support changing communities.

Joining other great global mass transit development initiatives, the NSW Government has identified stations on the Sydney Metro system which can be better integrated with the places around them, creating world-class places that will shape our city's future.

Transport for NSW has started the planning process with the lodgement of the Secretary's Environmental Impact Requirements (SEARs) with the Department of Planning and Environment. This is for the proposed integrated station developments at Victoria Cross in North Sydney and Pitt Street in the Sydney CBD.

FIND OUT MORE

We encourage people to come along to a session to meet expert members of the project team who will be happy to answer any questions.

COMMUNITY INFORMATION SESSIONS		
Thursday 16 November 2017	Victoria Cross	Fred Hutley Hall, 200 Miller
4-7pm	Station	Street, North Sydney
Tuesday 21 November 2017	Pitt Street	Masonic Centre,
4-7pm	Station	66 Goulburn Street, Sydney

For more information or to register for email updates contact:

sydneymetro.info sydneymetro@transport.nsw.gov.au 1800 171 386 Website

Email Call



City&Southwest

火車站整合工程

悉尼地鐵 (Sydney Metro) 是澳洲最大的公共交通項目,通 車后將徹底改變悉尼接下來幾代人的外出交通方式。

新公共交通系統不僅大大提高了客運能力 及其安全性和可靠性,也解鎖了悉尼成長 為國際大都市的潛力——為日新月異的社 區創造多樣化的新機會。

通過借鑒其它國際優秀公共交通系統的開 發經驗,新南威爾士州政府已確定了悉尼 地鐵系統中車站的選址,讓它們更好地服 務周邊地區,打造世界一流的社區,從而 更好地建設我們城市的未來。

新南威爾士交通運輸部 (Transport for NSW) 已依照規劃與環境部 (Department of Planning and Environment) 的《秘書 處環境影響要求》(the Secretary's Environmental Impact Requirements, 簡稱SEARs)開始進行規劃。這主要涉及對合併下述車站,建立綜合站的提議——悉尼北 部的Victoria Cross火車站和悉尼市中心的 Pitt Stree火車站。

了解更多詳情

我們鼓勵公眾來參加介紹會,與項目團隊的 專家面對面接觸,他們會很樂意回答您的任

2017年11月16日(週	Victoria Cross	Fred Hutley Hall, 200 Miller Street,
四)16:00-19:00	火車站	North Sydney
2017年11月21日 (週	Pitt Street	Masonic Centre, 66 Goulburn Street,
二) 16:00-19:00	火車站	Sydney

預了解更多詳情或註冊獲取電子郵件更新, 請聯繫

網站 sydneymetro.info

電影 sydneymetro@transport.nsw.gov.au 電話 1800 171 386

Figure 2.3 Media release



CONTRACTOR DESIGNATION

Wednesday, 1 November 2017
** New vision and stills in link below

NEW CITY METRO STATIONS TO SHAPE SYDNEY

New metro stations in the CBD and North Sydney are set to be the city's newest landmarks in their own right, offering retail, community, residential and commercial opportunities.

Victoria Cross and Pitt Street stations have been chosen as locations where Sydney could replicate mass-transit-oriented developments such as Hudson Yards in New York and Paddington Station on London's Crossrail.

Minister for Transport and Infrastructure Andrew Constance said this was a once in a generation opportunity to revitalise Sydney for the future.

"These great new destinations will be integrated with their surrounding environments, moulded on what is happening on other world-class mass transit systems," Mr Constance said.

"Sydney Metro will make it faster and easier to get around the city – but it also delivers an opportunity to create world-class destinations that will shape the city's future.

"Like metro stations around the world, stations on the new Sydney Metro system will be vibrant places and landmarks in their own right."

The planning process has started with integrated concept designs released for Victoria Cross and Pitt Street stations to deliver buildings that offer commercial, residential, community and retail opportunities.

Planning for integrated station design at Crows Nest will start next year. The new metro station at Martin Place will also be integrated into the area around it and the NSW Government is currently assessing an unsolicited proposal.

Sydney Metro Program Director Rodd Staples said work on the integrated designs can start while station construction is underway.

"Sydney Metro is more than just a world-scale public transport project, it's a defining

city-building opportunity," Mr Staples said.

"This is a chance to build more than just railway stations – through excellence in design and delivery, we will create fully-integrated places which are intuitive and safe, as well as architecturally unique.

"This is an opportunity to build on the revitalisation which Sydney Metro brings, creating truly landmark places and developments that showcases world's best practise for transit orientated developments."

Sydney Metro services start in the first half of 2019 on the Sydney Metro Northwest project, with metro rail to be extended in 2024 under Sydney Harbour, through the CBD and beyond to Bankstown.

Sydney Metro will have ultimate capacity of a new metro train every two minutes in each direction under the Sydney CBD.

Download new vision and stills: https://app.frame.io/d/aiKwFC3r

MEDIA: Alicia Wood I Minister Constance I 0418 280 618 Stavro Sofios I Sydney Metro I 0418 685 960

Figure 2.4 Sydney Metro website information

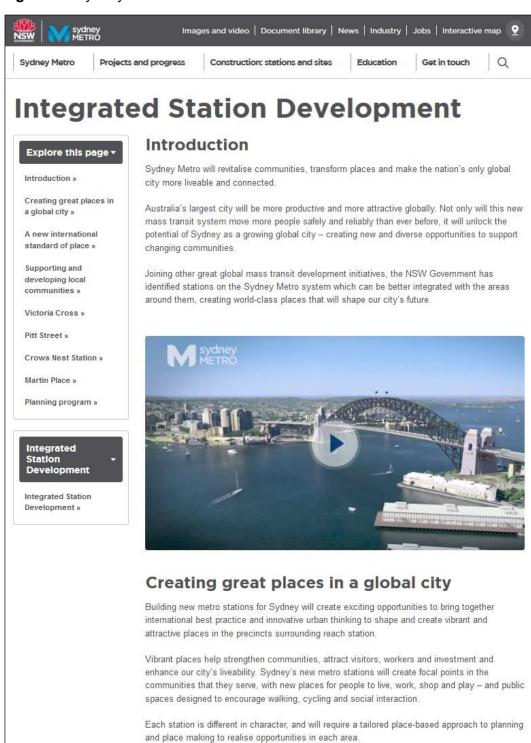


Figure 2.5 Integrated station development booklet








Figure 2.6 Pitt Street integrated station development newsletter



The new Pitt Street metro station is in a prime location in Sydney's CBD, close to cultural and commercial icons like Chinatown, Town Hall and the Queen Victoria Building.

It will better connect people to Sydney's thriving retail district and tourist landmarks – and the station precinct itself will be a new hub of commercial activity.

Integrated station development

The NSW Government has announced the start of a planning process for Pitt Street Station to be better integrated into the community and the areas around it.

There are two integrated station development sites – Pitt Street North (Park Street) and Pitt Street South (Bathurst Street). Pitt Street North is proposed to be a 47-storey mixed use tower which could include hotel and residential uses.

Pitt Street South is proposed to be a 65-storey residential tower with about 300 apartments and resident amenities. The proposed towers are consistent with existing and emerging developments in the area. They present a unique opportunity to add to the Sydney skyline.

In developing these proposals, the NSW Government has looked to other world-scale integrated station developments including Hudson Yards in New York and Paddington Station in London.

You're invited to a community information session to hear more about the proposal and have your say. This will be the first of several opportunities to have your say in this process.





The Sydney Metro team within Transport for NSW will hold community information sessions as part of early consultation on integrated station development.

Regrated station development.

Expert members of the project team will be available to answer any questions you have. Additional community information sessions will be held when the State Significant Development. Applications are lodged for each site in 2018.

Community information session

WHEN Tuesday 21 November, 4-7pm
WHERE Masonic Centre, 66 Goulburn Street, Sydney

The planning process

The Secretary's Environmental Assessment Requirements (SEARs) for integrated station development at Victoria Cross and Pitt Street will be requested in November 2017. This is required for the preparation of the State Significant Development Application.

Concept State Significant Development Applications (SSDA) are expected to be lodged for each site in the first quarter of 2018 and public consultation will follow The sites are classified as state significant given their scale and integration with Sydney Metro.





If you require the services of an interpreter, please contact the **Translating** and Interpreting Service on 151 450 and ask them to call **Sydney Metro** on 1800 171 386. The interpreter will then assist you with translation.

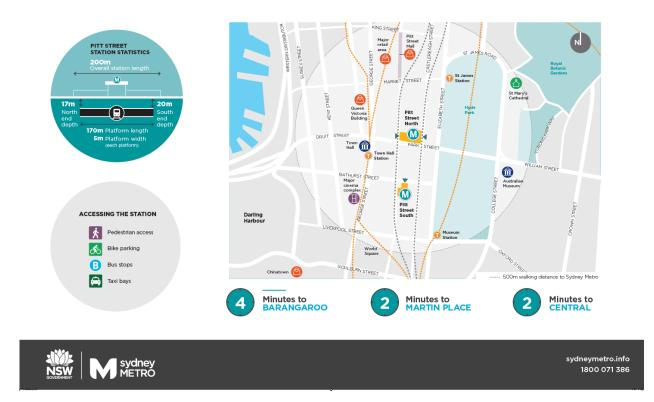
1800 171 386 sydneymetro@transport.nsw.gov.au

sydney city&southwest



Figure 2.7 Information boards used to illustrate Pitt Street integrated station development

Pitt Street Station



Pitt Street Integrated Station Development



3 Community engagement

3.1 Community contact and information points

The table below outlines community contact and information points in use on the project.

Table 3.1 Community contact and information points

Activity	Detail
Community information line (toll free)	1800 171 386
Community email address	sydneymetro@transport.nsw.gov.au
Website	www.sydneymetro.info
Postal address	Sydney Metro City & Southwest, PO Box K659, Haymarket, NSW 1240

3.2 Sydney Metro City & Southwest website

The Sydney Metro City & Southwest website was launched on 4 June 2015 to provide information on the project. The website is a central point of up to date information for the community and stakeholders including information from November 2017 on integrated station development.

Information on the website includes:

- Project overview:
 - Customer experience.
 - Benefits (economic, employment and sustainability).
 - Strategic context.
- Chatswood to Sydenham:
 - Project features.
 - Station and dive sites.
- Sydenham to Bankstown.
- Resources, including:
 - Project overviews.
 - Environmental impact statements.
 - State significant infrastructure application reports.
 - Community consultation submissions reports.

- Newsletters.
- Industry briefing presentations and documentation.
- Videos and animations.
- Online submission function.
- Contact information.

3.3 Community information sessions

Several community information sessions have been held in the Sydney CBD since the beginning of the project, including:

- 25 May 2016, 4-8pm Masonic Centre, 66 Goulburn Street, Sydney
- 21 November 2017, 4-7pm Masonic Centre, 66 Goulburn Street, Sydney

Figure 2.2 show an example of the advertisement used for the community information sessions on 21 November 2017.

Display boards at these sessions included information such as:

- Project overview.
- Tunnelling under the harbour.
- Project benefits.
- Metro trains.
- Fast, frequent metro.
- Saving time.
- Train features.
- Connectivity.
- Proposed timeline.
- New Sydney Metro stations, including Pitt Street.
- Integrated station development at Pitt Street (November 2017 sessions only).
- How to have your say.

Figure 2.7 shows examples of the information boards.

4 Stakeholder engagement

4.1 Stakeholder engagement

Transport for NSW's stakeholder consultation team has ensured all stakeholders are proactively engaged and informed about the project. Regular briefings via meetings, presentations and phone calls were held to keep stakeholders informed and to ensure key issues raised are addressed by the project.

4.2 Project-wide stakeholder engagement

The table below outlines stakeholders who have been briefed on the Sydney Metro project between 11 June 2014 and 26 July 2018.

Table 4.1 Stakeholder engagement

Stakeholder engagement		
Federal Government		
Australian Rail Track Corporation		
NSW Government		
Barangaroo Delivery Authority	Port Authority of NSW	
 CBD Coordination Office 	Roads and Maritime Services	
 Department of Planning & Environment 	State Emergency Service	
 Environmental Protection Authority 	Sydney Harbour Foreshore Authority	
Harbour Trust	Sydney Light Rail	
 Health NSW 	Sydney Trains	
 Heritage Council of NSW 	Transport Management Centre	
NSW Health – Sydney Local Health District	UrbanGrowth NSW	
Local government		
Bankstown Council	Liverpool City Council	
 City of Canterbury 	Marrickville Council	
City of Sydney	North Sydney Council	
Hills Shire Council	Willoughby City Council	
Lane Cove Council		

Stakeholder engagement

Regional organisation of councils

- Northern Sydney Regional Organisation of Councils – Hornsby, Hunters Hill, Ku-ring-gai, Lane Cove, North Sydney, Ryde and Willoughby Councils
- Southern Sydney Regional Organisation of Councils – Ashfield, Bankstown, Botany, Burwood, Canada Bay, Sydney, Hurstville, Kogarah, Leichhardt, Marrickville, Randwick, Rockdale, Sutherland, Waverley and Woollahra Councils
- Western Sydney Regional Organisation of Councils – Auburn, Fairfield, Blacktown, Blue Mountains, Bankstown, Hawkesbury, Holroyd, Liverpool, Parramatta and Penrith Councils

Federal Members of Parliament

Member for Bradfield

Member for North Sydney

State Members of Parliament

- Member for Canterbury
- Member for Holsworthy
- Member for Ku-ring-gai
- Member for Lane Cove

- Member for North Shore
- Member for Summer Hill
- Member for Sydney
- Member for Willoughby

Member of the Legislative Council

The Hon. Shayne Mallard

Peak bodies

- 10,000 Friends of Greater Sydney
- Action for Public Transport
- Australasian Railway Association
- Australian Institute of Architects
- BusNSW
- Committee for Economic Development of Australia
- Committee for Sydney
- Consult Australia
- Housing Industry Association
- Infrastructure Partnerships Australia

- Metropolitan Local Aboriginal Land Council
- NRMA Motoring and Services
- NSW Business Chamber
- NSW Commuter Council
- Planning Institute of Australia
- Property Council
- Sydney Business Chamber
- Tourism and Transport Forum
- Urban Taskforce
- Warren Centre for Advanced Engineering
- Western Sydney Business Chamber

Educational Institutions

- Church of England Grammar School (SHORE)
- Monte Sant' Angelo Mercy College
- The University of Sydney

- University of Wollongong
- Western Sydney University

Stakeholder engagement

Transport specialists

Dr Gary Glazebrook
 Mr Ron Christie

Community and interest groups

- Artarmon Bushcare Group
- Artarmon Progress Association
- Chatswood West Ward Progress Association
- · Friends of Sydney Harbour
- Holtermann Precinct Committee
- Ian Kiernan
- Lavender Bay Precinct Committee
- Millers Point Community Working Party
- Millers Point, Dawes Point & The Rocks Public Housing Tenants

- Naremburn Progress Association
- North Shore Historical Society
- North Sydney Sunrise Rotary Club
- RedWatch
- Stanton Precinct Committee
- Waverton Precinct Committee (Berry's Bay)
- WestConnex Action Group
- Willoughby District Historical Society
- Wollstonecraft Precinct Committee

Utilities

- AARNet
- AMCOM/Vocus
- Ausgrid
- iPrimus
- Jemena
- NBN Co
- Nextgen/Visionstream

- Optus/Uecomm
- Sydney Water
- Telstra
- TPG (AAPT/Powertel/PipeNetworks)
- TransGrid
- Verizon/Worldcom
- Viva Energy

5 Industry engagement

The industry briefings detailed plans for Sydney Metro City & Southwest, the scope of works and the process for industry to contribute to the project and take part in its delivery.

Industry representatives came from Australia and overseas including the United Kingdom, USA, Singapore, Hong Kong, Spain, South Korea, Japan, Italy, Germany, China, Austria and France.

Starting from mid-2015, Sydney Metro has held seven industry briefings attended by over 3000 industry representatives from Australian and international firms. The briefings detailed plans for Sydney Metro and the process for industry to contribute and take part in delivery.

This engagement process has maximised industry input at this early stage and helped ensure an outcome that provides an outstanding transport product, which is value for money and puts the needs of the customer first.

6 Environmental Impact Statement consultation – Pitt Street South OSD

6.1 Public exhibition and consultation

The concept SSD Application for Pitt Street South OSD including the EIS will be required to be publicly exhibited in accordance with the statutory requirements. Advertisements will be placed in newspapers to advise of the public exhibition and where the EIS can be viewed. This process will be undertaken by the Department of Planning and Environment (DPE), as part of it statutory obligations under the Environmental Planning & Assessment Act 1979.

Sydney Metro will also undertake consultation and engagement activities during the statutory public exhibition of the EIS including:

- Awareness and marketing campaigns
- Community information sessions
- Displays at council offices
- Doorknocks
- Email updates
- Enquiries and complaints hotline
- Environmental Impact Statement summary document
- Fact sheets
- Government stakeholder engagement
- Local business engagement
- Media releases
- Newspaper advertising
- Place Managers
- Project briefings and presentations
- Social media updates
- Stakeholder meetings
- · Website, animations and online forums

6.2 Submissions

During the exhibition period, all stakeholders will be invited to make submissions to the DPE in response to the environmental assessment.

Once the exhibition period closes, a submissions report will be prepared to address the issues raised in the submissions received. The report will then be submitted to the DPE and made publicly available.

Stakeholders who made public submissions will be formally advised of receipt of their submission by Sydney Metro and provided with a submission number, which will then be referenced in the submissions report.